

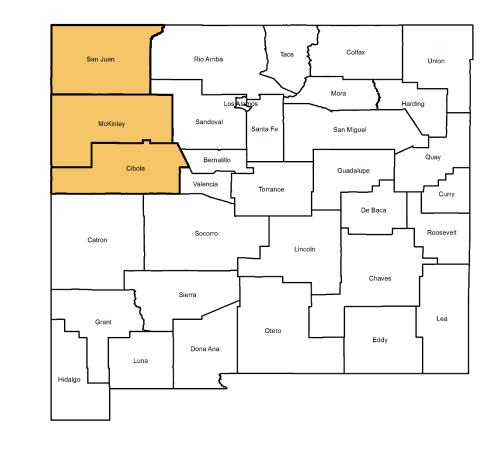
# NORTHWEST NEW MEXICO COUNCIL OF GOVERNMENTS

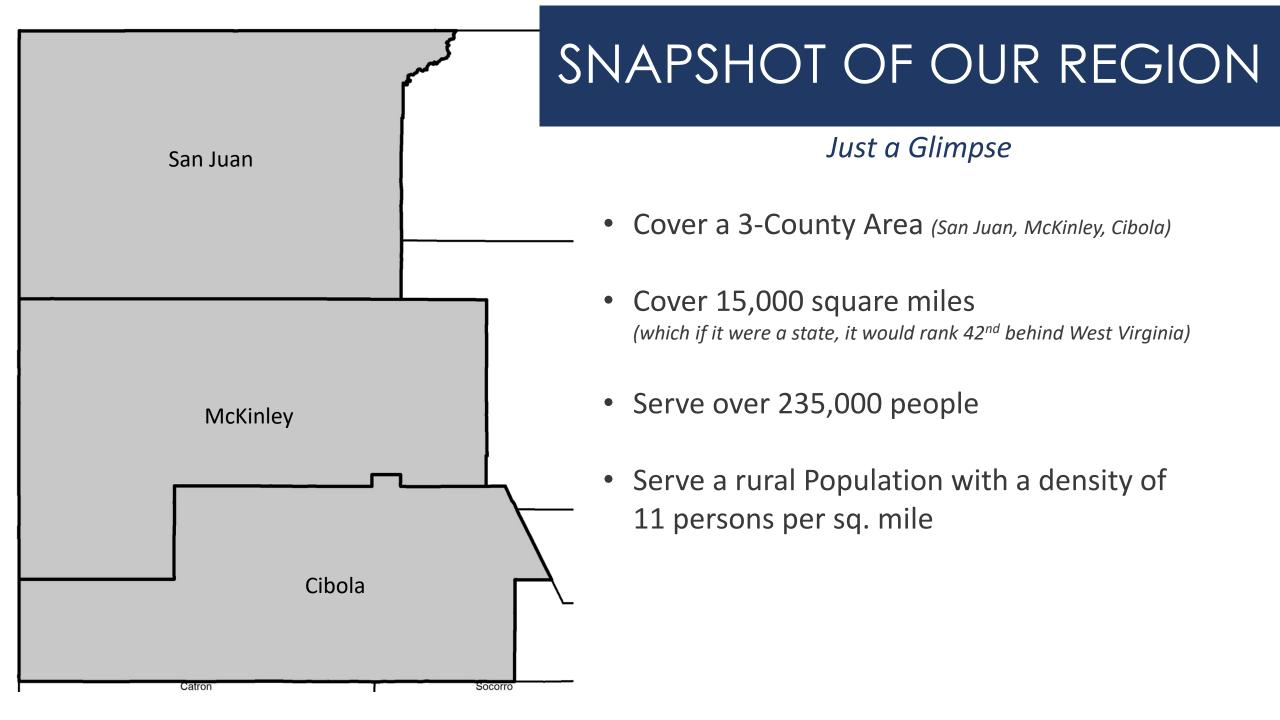
"Leading the field to empower communities and move the region"

# NORTHWEST NEW MEXICO

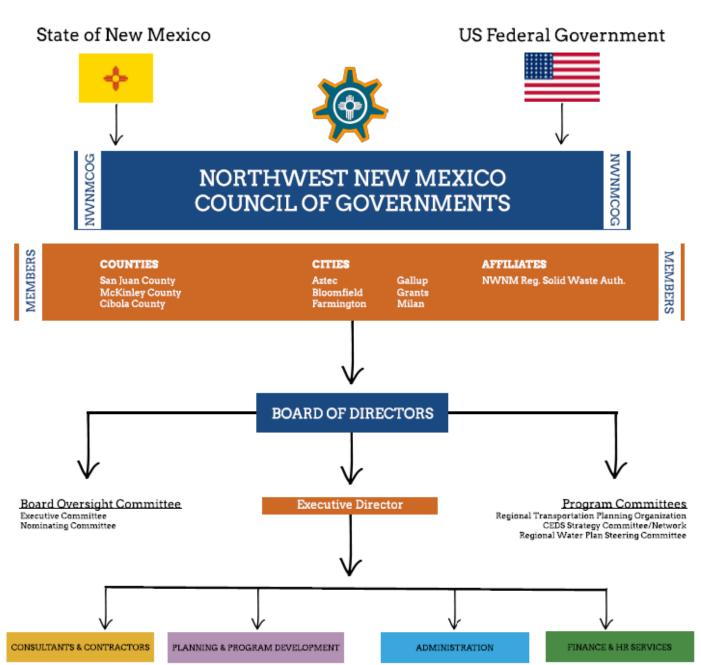
## OUR REGION







## **ORGANIZATIONAL CHART**



# COG STRUCTURE

The COG has supported the planning and development needs of Northwest New Mexico for fifty years. The COG has a dual designation as a quasi-governmental and regional planning agency for the State of New Mexico Local Government Division and the US Economic Development Administration as a Planning & Development and Economic Development district.

Education: Experience/Certifications:



Name: Title: Hometown: Time at COG: Education:

Name:

Hometown:

Time at COG:

Title:

Evan Williams

Somerville, NJ

18 years

Executive Director

Emerging Leaders Program Graduate (EDA/NADO) New Executive Directors Training (NADO) ٠ Angelina Grey Associate Planner II Vanderwagen, NM 3 years Associate's in Liberal Arts, May 2005, UNM-Gallup Bachelor's (Dual) in Anthropology and History, 2009, UNM Master's in Community and Regional Planning, 2017, UNM Certifications in SMAW welding and GIS/T

Bachelor's Degree, Carroll School of Management, Boston College

Experience/Certifications:

Professional experience with providing technical assistance with annual funding programs (i.e. ICIP, CDBG, WTB, ALSTD), and comprehensive plan development



Title: Hometown: Time at COG: Education:

Michael Sage Name: **Regional Economic Program Manager** Gallup, NM 6+ years Master of Public Administration (UNM-2017) Bachelor of Arts - Political Science & Economics (UNM-2005) Certified Economic Developer (CEcD)

Experience/Certifications:



Robert Kuipers Associate Planner II / Transportation Program Manager Rehoboth/Gallup, NM and Ganado/OakSprings AZ 10 years Bachelor of Arts in Psychology, Calvin College, Grand Rapids, MI Multiple Training citations in a variety of fields - especially substa

Arizona Department of Education and Navajo Nation for services t

Name: Title: Hometown: Time at COG:

Martina Whitmore Administrative Assistant Gallup, NM 11 years Bachelor of Arts in Criminology, University of New Mexico Certified Procurement Officer

- Accounts Payable and Accounts Receivable
- Payroll, Taxes, & Insurance

Planner / Planning Team Leader

٠ Ouickbooks

Brandon Howe

Prewitt, NM

4 years

- Audit Support
- **Contract and Grant Management**



Experience/Certifications:

All of my professional experience has been at a Council of Governments. Experience in implementing State Grant in Aid, Local Government, and NMDOT Regional Transportation Planning Organization work programs.

Bachelor of Arts in Environmental Planning and Design, University of New Mexico - School of Architecture and Planning

Master of Community and Regional Planning, University of

New Mexico - School of Architecture and Planning

Name: Title: Hometown: 'ime at COG: Education:

Experience/Certifications:

**Carrie House** Associate Planner II Oak-Pine Springs, AZ, Thoreau, NM 4 years

Master of Fine Arts Film, Vermont College of Fine Arts Bachelor of Fine Arts Visual Effects/Animation, Santa Fe University of Art & Design Construction Techni-Business, Electronic Publishing; University of New Mexico Natural Resources Conservation, University of Montana

Drafting Certificate. General Building Contractors License (GB-98, Commercial & Residential) Commercial Driver License (Class A, Double/Triple Trailers, Tanker, & Passenger Bus) Heavy equipment operator. Writer. Filmmaker. Firefighter.

Trail Design Specialist (USFS, Bob Marshall Wilderness, MT, Gallup YCC, Zuni Mountains) US Census Bureau: Addressing, Boundary Annexation, Participant Statistical Areas Program, **Complete Count Committee** 

Geographic Information Systems, spatial and data mapping

# YOUR TEAM



# ANNUAL WORK PROGRAM

McKinley Country       Member Dues & State Grant-in-Aid       USDOC/EDA: Neglonal CEDS Planning & TA       NMDOT: Nontwest RTPO       Planning       Trail of the Ancients Byway         SAN JUAN COUNTY       Legislative T.A.       - Regional CEDS Planning & TA       - Regional CEDS Plan & TA       - Regional CEDS Plan & TA       - Regional CEDS Plan & TA       - Regional TIPR       - Regional TIPR       - Regional CEDS Plan & Ta       - Regional CEDS Plan & Ta	LOCAL & REGIONAL GOVERNMENT SERVICES		BASE PRO [Recurring Gram		CENTER FOR REGIONAL INNOVATION		
NWNMRSWA       • NewMARC-Statewide       • Data/Demographics       EPA:         • NADO-National       • Data/Demographics       EPA:       Regional Brownfields         EDA-RLF:       Enterprise Loan       TRAILS PLANNING, DESIGN,	MCKINLEY COUNTY SAN JUAN COUNTY CITY OF AZTEC CITY OF BLOOMFIELD CITY OF FARMINGTON CITY OF GALLUP CITY OF GRANTS VILLAGE OF MILAN	<u>Member Dues</u> & <u>State Grant-in-Aid</u> • Legislative T.A. • Organizational Dev. • Projecteering • ICIP & CDBG • Grantsmanship T.A. • Rural Development • Fed/State Clearinghouse • Regional Initiatives • Strategic Planning • Panoramic Website • NewMARC-Statewide	USDOC/EDA: • Regional CEDS Planning & TA • Regional Economic Dev Orgs Collaborative • Statewide CEDS Plan & Jobs Council TA • Native American EDIS • Quarterly EDA Consultation • Project Management/TA • EDA Project Applications • Project Tracking/Reporting • Data/Demographics	<u>NMDOT: Nonthwest RTPO</u> • RTPO Management • Long Range Planning • Regional TIPR • Technical Support • Other Activities & Projects • Work Program & Budget	<ul> <li>Regional &amp; State Water Planning</li> <li>Navajo-Gallup Water Supply Project</li> <li>McKinley County Water System Regionalization</li> <li>Water System Dev &amp; Finance</li> </ul> Regional Energy Efficiency & Conservation Program: <ul> <li>McKinley County Facility Audits</li> <li>Gallup Facility Audits</li> <li>Gallup Facility Audits</li> <li>McKinley County Energy Services Performance Contract</li> </ul> USDA/NIMSU Stronger Economies Together (SET) Initiative	<ul> <li>Adventure Gallup &amp; Beyond</li> <li>Trail of the Ancients Byway</li> <li>Four Corners GeoTourism</li> <li>Zuni Mountain Trails Partnership</li> <li>Ancient Way Arts Trail</li> <li>Route 66 National Byway</li> </ul> McKinley County Comp Plan <ul> <li>Community Wildfire Plans</li> <li>San Juan Utility Study</li> <li>Alternative Fiscal Agency</li> </ul> EPA: <ul> <li>Regional Brownfields Assessment Coalition</li> </ul>	



Breaking down silos; Weaving stronger communities together... R

E

G

Ν





Construction



Funding



**Project Planning** 

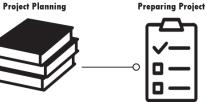
committed \$17.5k loca

\$350

INCREASE MULTI-

TRANSPORTATION

**RESIDENTS OF THE** 







T	11-1	TI	-	East Nizhor Road Diet -	Contract and a second	
East	Nizhor	II Boul	evard	R	oles	
Pool	Dial			ROLE	ENTITY /	PERSON
Road	Diet			Accountable Entity		f Gallup in Ustick
				Champion(s)	C.B.	Strain
Projecteering Summ	ary			Support	DES, NWNN	ICOG, RTPO
Alter and a	Dhanina	Charles and		Consult	NM	DOT
	Phasing	Strategy		Informed		sinesses, City egislators,
PHASE I	PHASE II	PHASE III	PHASE IV			munity
Design & Construct	Construction	Construction	Construction			Action
Design of the two intersections and E. Nizhoni Blvd. City was	Reconstruct Nizhoni Blvd & College Drive Intersection. Design has been	To construct the road diet along E. Nizhoni Blvd from the 2nd Street to the	To reconstruct E. Nizhoni Blvd & 2nd Street Intersection including Road			Action I
awarded \$332k from	completed and City was	College Drive including	Diet transition infrastructure	STEPS RESPONSI	BLE PARTY	ACT
NMDOT TPF and	awarded \$708K in MAP	sidewalks, crossings,	including sidewalks,			

s Design has been completed and City was awarded \$708K in MAP funds and has committed \$236k \$944K			College Drive including sidewalks, crossings, drainage and safety improvements. \$1.8M	Diet transition infrastructure including sidewalks, crossings and safety improvements. \$1.5m
	D PROVIDE A RIDOR FOR	This secti highly us accidents 20-year sidewalk/ UNM-Gal Center n intersecti Blvd/Colli drainage,	ed pedestrian and blcycling i, injuries, and near misses. The walkability/bicycling effort the bike path from Downtown Gallup lup, RMCHCS Hospital and O enclaal offices. This project i ons, notably 2nd Street/Nich ege Drive Intersection. It will ad and other safety improvements	sidewalks or shoulders making this contror an identified hot spot for his is the "Inddle mile" between a at includes 2nd Street (NMK02) and College Drive that connects to Dinks, and Callup Indlan Medical Indués the improvement of two ni Bivd Intersection and Nizhoni of delwalks and Improve crossings. This project includes a road diet to courage waking and bicycling for

a belle alle rest in the	t Nizhor d Diet -	Circles of the second				
	R	oles		Fundin	g S	trategy
	ROLE	ENTITY /	PERSON	SOURCE	PRC	GRAM & AMOUNT
Accou	ntable Entity		f Gallup nn Ustick	Local		Phase III TPF (5%) - \$90,000 Phase IV
-	umpion(s) Support		Strain MCOG, RTPO	State	CN	MAQ (14.56%) - \$218,400 Phase III TPF - \$1,710,000 Phase IV
	consult formed	Hospitals, Bu Officials, I	IDOT usinesses, City Legislators, munity	Federal	20	CMAQ - \$1,281,600 22 Earmark - \$3,100,000 (optional)
			Actio	n Plan	1.	
STEPS	RESPONSI	BLE PARTY		ACTION		TIMELINE
1	DES	/ City	Design Compl	lete w/ NMDOT approv	al	August 2021

TEPS	RESPONSIBLE PARTY	ACTION	TIMELINE
1	DES / City	Design Complete w/ NMDOT approval	August 2021
2	City / RTPO	Project Feasibility Form Consultation	June 11, 2021 June 28 - 30, 2021
3	City	Acceptance of MAP Grant Agreement & Inclusion into budget and priority plans	June 2021
4	City / RTPO	CMAQ Application Submission (Phase IV)	September 30, 2021
5	City	Ensure Inclusion in ICIP	September 2021
6	City / DES	Phase I Construction Bid	October 2021
7	City / NWNMCOG	NM Legislative Capital Outlay	November - January 2021
8	City / NWNMCOG	Transportation Project Fund Application (Phase III)	May 2022
		Produced by the Northwe	st New Mexico Council of Governme

## We Call It "Projecteering"

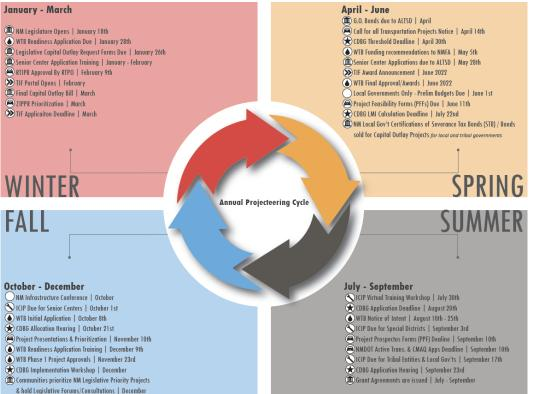
From Project Concept to Ribbon-Cutting and beyond to Asset Management A New Paradigm for Infrastructure Planning, Development, & Financing

## Full Cycle Planning:

Understanding that planning is a 365-day a year process to identify, prioritize, ready, fund, and manage projects. The concept with project planning is to create an implementation plan that identifies timelines, roles, tasks, and lead/support persons that will be responsible to move projects from an "idea" to investment grade "project".


## Full Circle Funding:

The landscape for project funding is extremely limited and competitive. Our belief is that fully funded projects will need to attract a 360° portfolio of investments. To complete a project, communities will need to submit applications to a variety of funders and programs.



# Infrastructure Needs

- Water | Storage, Treatment, Delivery, Regionalization | Water Trust Board
- Healthcare | Recovery
- Emergency Response, Public Safety, & Resiliency
- Wastewater
- Transportation | Transportation Project Fund
- Rural Housing
- Utility Infrastructure
- Drainage
- Broadband & Telecommunications
- Trails, OutRec, & Creative Placemaking
- Shovel-ready Sites | Catalytic Projects
  - Rail-served Industrial Parks



## Recommendations

Upgrade the Infrastructure Capital Improvement Plan database to a userfriendly, real-time, and transparent platform. <u>Dashboard</u>

Replicate the Regional Transportation Planning Organization process model (e.g. Water, Economic Development, Broadband)

Invest in projecteering and capacity-building

New local government management talent delivery model

Statewide Infrastructure Investment Plan to set targets and then deploy, empower, and fund FUNDIT

Predictable, dedicated, and flexible funding with low barriers to entry. (EDA NOFOs example)

## Ideas on Better Managing Capital Improvements in New Mexico

Capital improvements financing and management are changing. Here are some of the current trends:

 Historic downturn in public works expenditure since its peak;

- Shifting responsibilities down from federal/ state funding to local level funding;

 Increasingly strict environmental regulations regarding water, wastewater and solid waste.

The Infrastructure Development Assistance Program (IDAP), operating out of the University of New Mexico, has a multi-faceted approach to help prepare New Mexico to reorganize capital improvements planning and financing on the state, regional and local levels. In a September draft of their paper "Infrastruture and Economic Vitality in New Mexico," IDAP presents recent data on infrastructure investment and needs. IDAP develops a rationale for greater commitment within New Mexico to deliberate infrastructure development policies.

Citing examples of state programs in Ohio, Washington, South Carolina and South Dakota, the paper suggests that states which are serious about economic development are also serious about improving their public infrastructure.

Proposals presented in IDAP's draft paper foran integrated state economic development system are:

1. A coordinated capital improvements system including state, regional and local programs;

2. Cooperation among all state agencies with economic development and capital improvement responsibilities, including executive and legislative bodies;

3. Predictable, dedicated state funding on a long-term schedule, usually ten years, which is distinguishable from fiscal budgets and self-help contributions from the local governments;

4. Integrated information system, including a geographic information data base for analyzing economic development projects and trends.



## Questions or Comments?

Evan Williams Executive Director Northwest New Mexico Council of Governments 106 W. Aztec Avenue, Gallup, NM 87301 P: 505-722-4327

E: <u>ewilliams@nwnmcog.org</u>

www.nwnmcog.com