STEPHANIE GARCINE State Land Office Venting/Flaring Issues on State Land

DMM15510A

METICO STATE LAND

Economic and Rural Development Committee

October 29, 2019

### OPEN Agriculture Land Stewardship Renewable Energy Outdoor Recreation Oil, Gas and Minerals Business Development





- State Land Office Overview
- Methane Issues on State Oil and Gas Leases
- Questions?



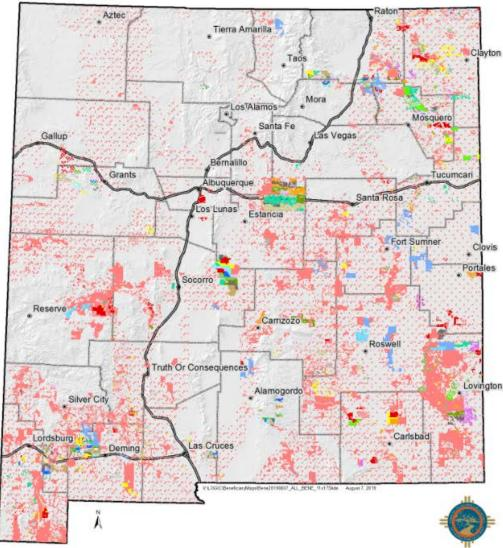
## What We Do


- Energy development (oil, gas, wind, solar, geothermal, etc.)
- Agriculture (8.8 million acres)
- Mining (sand and gravel, etc.)
- Science and tech and parks (Sandia, West Mesa)
- Affordable housing (Tierra Madre)
- Recreational uses (golf course, trails, state parks, Bern.co. amphitheater)
- Mixed use planned communities (Mesa del Sol, Rio Rancho, Las Cruces)
- Economic development leases (Spaceport, City of Santa Fe, Sandoval County, Lea County)
- Broad array of commercial activities (Walmart, hotel, telecom, etc.)
- Film (Preacher, Midnight Texas, Better Call Saul, Roswell, Army of the Dead, Only the Brave, etc.)





## Who We Work For



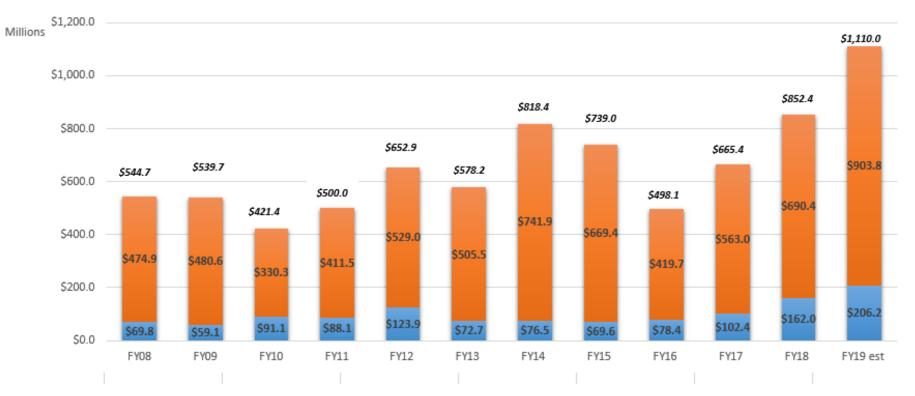


-



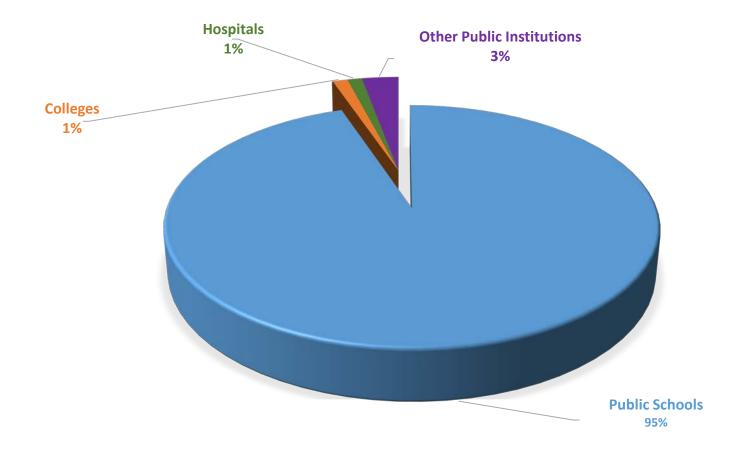
# State Land Office Earnings By Year







# Distributions by Beneficiary Type





- Responsible, efficient oil and gas development
- Prevent and reduce waste of public resources
- Collect what is owed to trust beneficiaries; fair value for Trust land
- Fill key vacancies tied to revenue generation (e.g., royalty auditors)
- Increase capacity to handle Permian workload
- Enhance environmental and cultural protections
- Streamline business operations
- Healthy land and communities

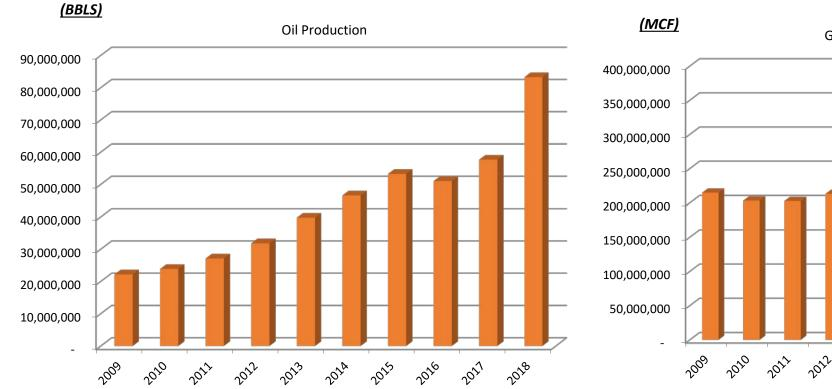


# Recent Oil and Gas Initiatives

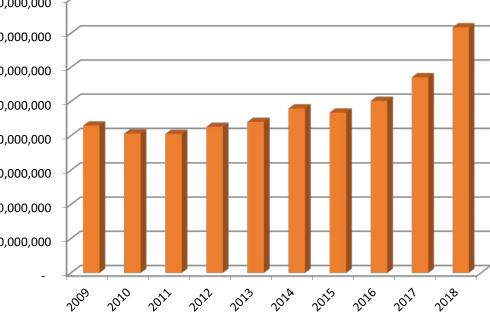
- Established Oil and Gas Advisory Committee
- Created Water Bureau in Oil, Gas, and Minerals Division (3 FTE)
- Issued directive expediting infrastructure necessary to prevent natural gas waste and requiring infrastructure assessment in selecting tracts for lease sales
- Implemented new fair value minimum bids for monthly oil and gas lease sale
- Rebuilding audit capacity (royalty audit collections already 47% over 2018)
- Increased the number of field staff dedicated to covering the SE by over 50%
- Secured satellite imagery of Permian to help identify trespass, spills, conduct reviews, etc.
- Streamlined lease assignment process
- Required public hearings for large-scale projects (SB 458)
- Issued a moratorium on new oil, gas, and mineral leasing around Chaco



# State Trust O&G Production 2009-2018

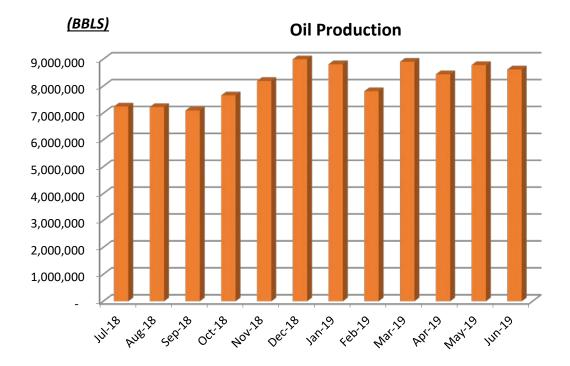


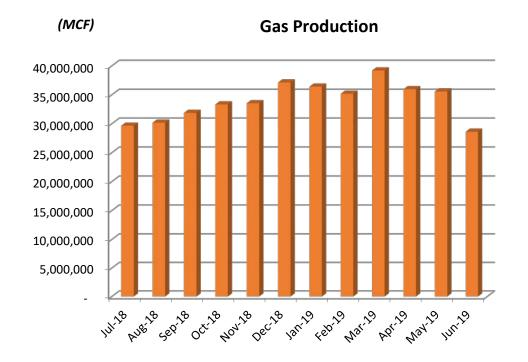
#### Gas Production





## State Trust O&G Production FY19





# Venting and Flaring on State Trust Land

Permian Basin: July 2018 – Sept 2019

Venting and Flaring on State Trust Lands

#### Thousands of cubic feet

- 1.0 964.0
- 964.1 3,080.0
- 3,080.1 6,393.0
- 6,393.1 12,255.0
- 12,255.1 55,341.0

County Lines

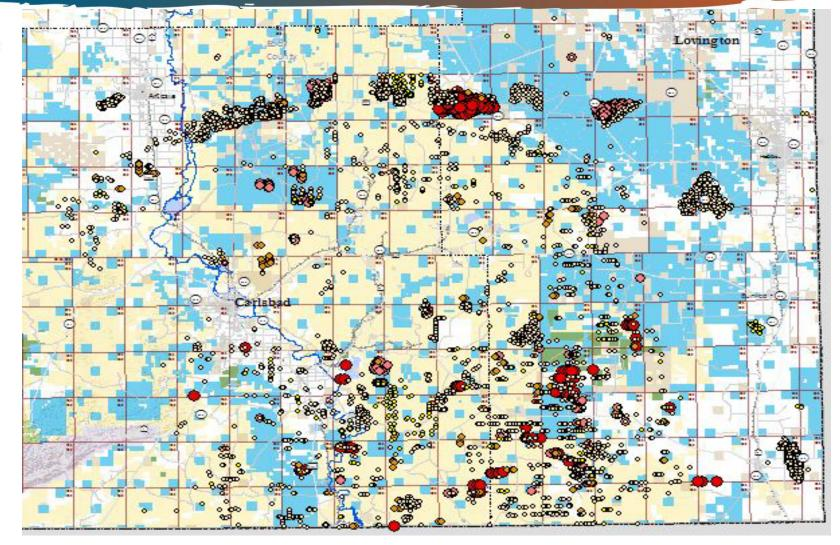
New Mexico State Trust Lands

Subsurface Estate

- Surface Estate
- Both Estates

Federal Surface Ownership

- Bureau of Indian Affairs/Tribes Bureau of Land Management Bureau of Reclamation Department of Agriculture USDA Forest Service
- Fish and Wildlife Service
- National Park Service





### Venting and Flaring Northwest Corner: July 2018 – Sept 2019

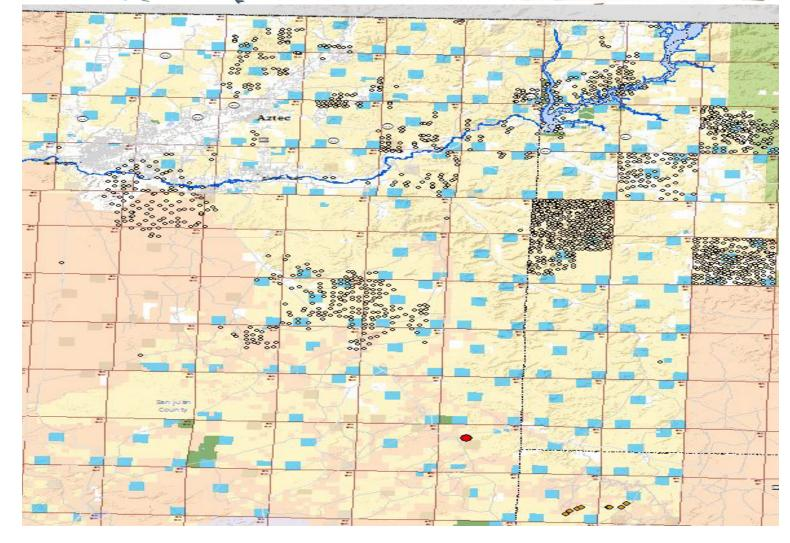
#### Venting and Flaring on State Trust Lands

#### Thousands of cubic feet

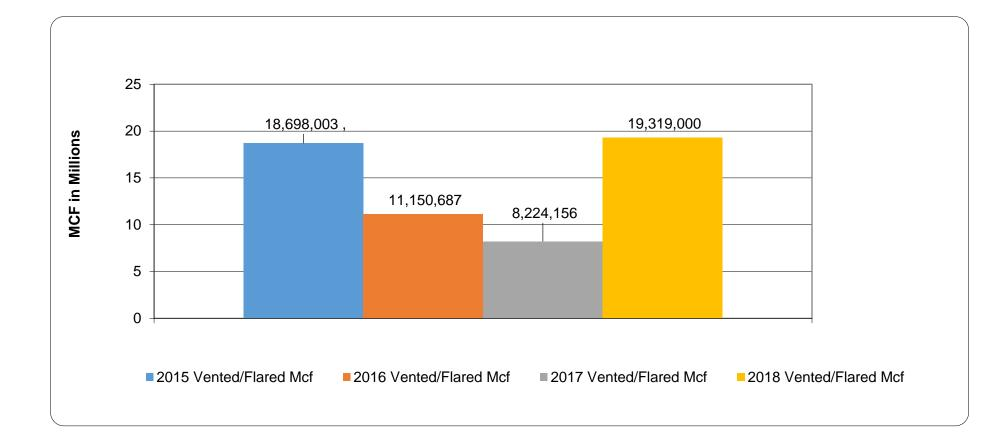
- 1.0 964.0
- · 964.1 3,080.0
- 3,080.1 6,393.0
- 6,393.1 12,255.0
- 12,255.1 55,341.0
- County Lines

New Mexico State Trust Lands

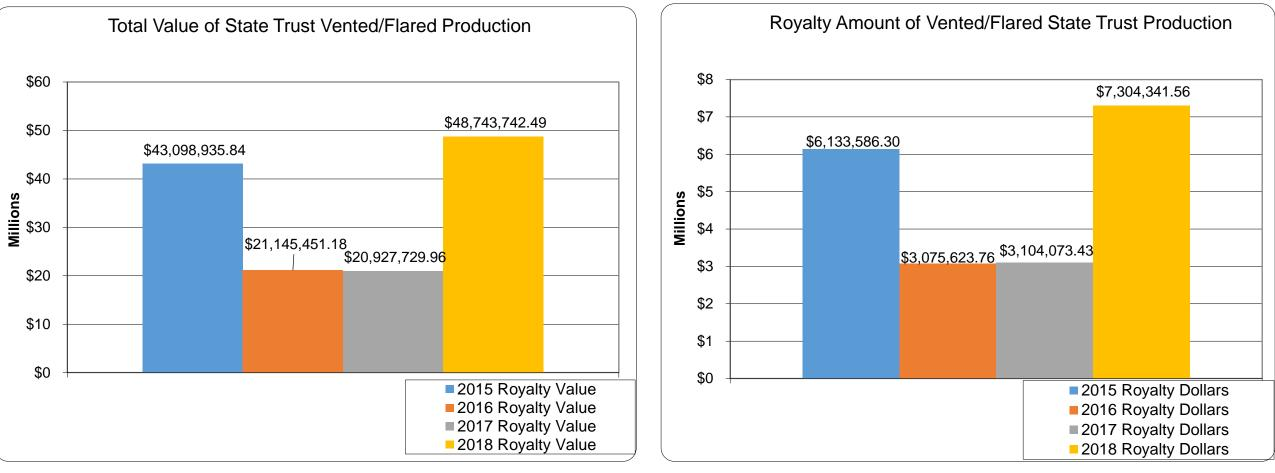
- Subsurface Estate
- Surface Estate
- Both Estates
- Federal Surface Ownership
  - Bureau of Indian Affairs/Tribes Bureau of Land Management Bureau of Reclamation
  - Department of Agriculture
  - USDA Forest Service
  - Fish and Wildlife Service
  - National Park Service





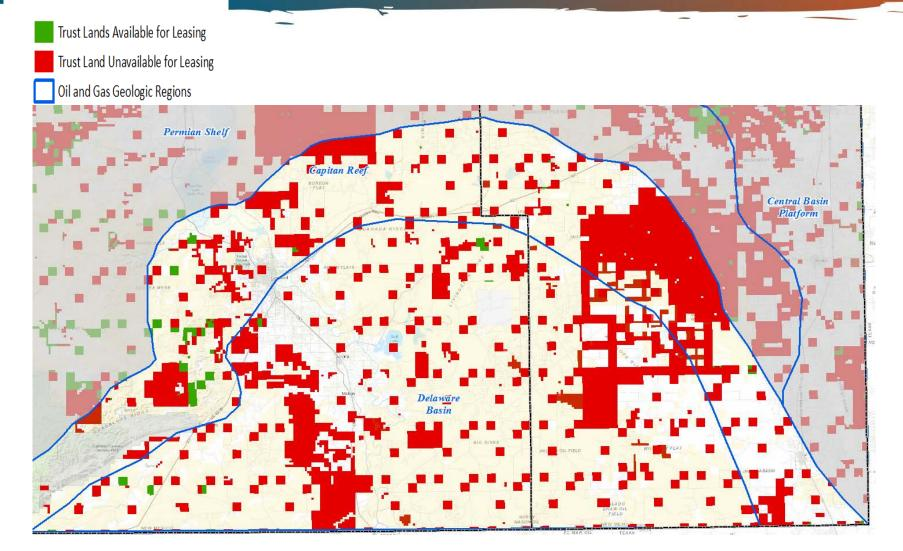






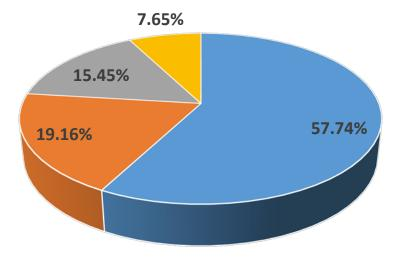


# Trust Lands Available for Oil and Gas Leasing – Permian Basin





# Active Leases by Royalty Rates




Royalty Rate	# of Active Lease	% of Total
1/8 <sup>th</sup> (12.5%)	4,146	57.74%
1/6 <sup>th</sup> (16.667%)	1,376	19.16%
3/16 <sup>th</sup> (18.75%)	1,109	15.45%
4 (Eth (200/)	540	7 (59)
1/5 <sup>th</sup> (20%)	549	7.65%

• 1/8th • 1/6th = 3/16th • 1/5th

# The average royalty rate on active leases is about 14%




- Work with BBER (UNM) to assess fiscal impact of venting and flaring on state trust lands
- Active participation in Methane Advisory Panel / OCC rulemaking
- Review tracts prior to lease sale to determine proximity to existing infrastructure
- Prioritize consideration of Rights of Way necessary to reduce the likelihood of venting/flaring
- Legislation clarifying oil and gas lease language



### **Questions?**

### Jordan Kessler Assistant Commissioner of Mineral Resources jkessler@slo.state.nm.us



### NEW MEXICO COMMISSIONER OF PUBLIC LANDS

